

Major Road:	SHELBOURNE STREET
Minor Road:	CEDARGLEN ROAD
Municipality:	District of Saanich
File Name:	Shelbourne Street And Cedarglen Road - February 2023.xlsx
Location #:	TIN000530
Count ID:	2023037
Date:	February 28, 2023
Day-of-week:	Tuesday

Intersection Type:	3-leg
Signalized:	No
Weather:	Rain in morning, Partly cloudy, 5°

Vehicle Classification: Car, Trucks, Pedestrian, Bikes

Time of Day	Start	End	Duration
AM	07:30	09:30	02:00
MD	-	-	-
PM	14:00	18:00	04:00
Total	07:30	18:00	06:00

Notes

Comments

Shelbourne Street And Cedarglen Road -Febru... - TMC

Tue Feb 28, 2023

Full Length (7:30 AM-9:30 AM, 2 PM-6 PM) All Classes (Motorcycles, Lights, Single-Unit Trucks, Articulated Trucks, Buses, Pedestrians, Bicycles on Road, Bicycles on Crosswalk) All Movements ID: 1045666, Location: 48.479835, -123.335547,

Site Code: TIN000530



McElhanney

Provided by: McElhanney Kamloops 710 Laval Crescent, Kamloops, BC, V2C5P3, CA

Leg	Shelbou	rne St				Sidewalk	Only	Shelbour	ne St				Cedargle	n Rd				
-	Southbo	und				Westbour	nd	Northbou	ınd				Eastboun					
Time	R	Т	U	Арр	Ped*	Арр	Ped*	Т	L	U	Арр	Ped*	R	L	U	Арр	Ped*	Int
2023-02-28 7:30AM	0	84	0	84	4	0	1	27	1	0	28	0	4	0	0	4	4	116
7:45AM	1	92	0	93	1	0	1	32	0	0	32	0	1	0	0	1	2	126
Hourly Total	1	176	0	177	5	0	2	59	1	0	60	0	5	0	0	5	6	242
8:00AM	0	74	0	74	2	0	0	48	0	0	48	0	1	0	0	1	3	123
8:15AM	1	89	0	90	3	0	6	65	0	0	65	0	4	1	0	5	0	160
8:30AM	1	78	0	79	2	0	1	56	1	0	57	0	1	1	0	2	3	138
8:45AM	0	68	0	68	3	0	0	44	3	0	47	0	2	3	0	5	0	120
Hourly Total	2	309	0	311	10	0	7	213	4	0	217	0	8	5	0	13	6	541
9:00AM	1	55	0	56	1	0	1	58	0	0	58	0	2	0	0	2	3	116
9:15AM	1	55	0	56	0	0	0	42	1	0	43	0	3	0	0	3	1	102
9:30AM	0	0	0	0	0	0	0	0	0	0	0	0	0	0	0	0	0	0
Hourly Total	2	110	0	112	1	0	1	100	1	0	101	0	5	0	0	5	4	218
2:00PM	3	73	0	76	4	0	10	70	0	0	70	0	3	0	0	3	2	149
2:15PM	1	66	0	67	2	0	4	70	3	0	73	0	3	1	0	4	3	144
2:30PM	0	65	0	65	2	0	9	87	7	0	94	0	4	1	0	5	1	164
2:45PM	0	81	0	81	1		6		6	0	87	0	5	2	0	7	1	175
Hourly Total	4	285	0	289	9	0	29		16	0	324	0	15	4	0	19	7	632
3:00PM	0	96	0	96	3	0	3		2	0	88	0	3	1	0	4	3	
3:15PM	1	84	0	85	2	0	9		10	0	112	0	7	1	0	8	2	
3:30PM	1	74	0	75	3	0	1	104	7	0	111	0	4	2	0	6	1	192
3:45PM	2	65	0	67	1	0	3		4	0	104	0	4	0	0	4	1	175
Hourly Total	4	319	0	323	9	0	16		23	0	415	0	18	4	0	22	7	760
4:00PM	1	78	0	79	0	0	0	105	3	0	108	0	2	2	0	4	0	
4:15PM	0	76	0	76	1	0	2	95	6	0	100	1	4	4	0	8	3	
4:30PM	0	67	0	67	1	0	6		7	0	116	1	3	2	0	5	0	
4:45PM	2	67	0	69	5	0	5		7	0	99	3	5	0	0	5	2	173
Hourly Total	3	288	0	291	7	0	13		23	0	424	5	14	8	0	22	5	
5:00PM	2	82	0	84	2	0	8		5	0	102	0	1	3	0	4	3	
5:15PM	2	76	0	78	4	0	3		8	0	113	0	2	2	0	4	4	195
5:30PM	0	82	0	82	2	0	4		4	0	113	0	6	1	0	7	2	
5:45PM	3	73	0	76	0	0			5	0	108	0	4	4	0	8	4	192
Hourly Total	7	313	0	320	8		15		22	0	450	0	13	10	0	23	13	
6:00PM	0	0	0	0	0	0	0		0	0		0	0	0	0	0	0	
Hourly Total	0	0	0	0	0	0	0	0	0	0	0	0	0	0	0	0	0	0
			_							_								
Total	23	1800	0	1823	49	0	83		90	0	1991	5	78	31	0	109	48	3923
% Approach	1.3%			-	-	-	-	95.5%	4.5%		-	-	71.6%	28.4%		-	-	┝──┤
% Total		45.9% 0			-	0%	-	48.5%			50.8%	-	2.0%	0.8%		2.8%	-	
Motorcycles	0	0	0	0	-	0	-	0	0	0	0	-	0	0		0	-	0
% Motorcycles	0%	0% 0		0%	-	-	-	0%	0%		0%	-	0%		0%	0%	-	0%
Lights	21	1750	0	1771	-	0	-	1866	89	0	1955	-	76	31	0	107	-	3833
% Lights		97.2% 0			-	-	-		98.9%		98.2%	-	97.4%	100%		98.2%	-	97.7%
Single-Unit Trucks	1	6	0	7	-	0	-	9	0	0	9	-	0	0		0	-	16
% Single-Unit Trucks	4.3%	0.3% 0		0.4%	-	-	-	0.5%	0%		0.5%	-	0%		0%	0%	-	0.4%
Articulated Trucks	1	0	0	1	-	0	-	1	0	0	1	-	0	0	0	0	-	2
% Articulated Trucks	4.3%	0% 0		0.1%	-	-	-	0.1%	0%		0.1%	-	0%		0%	0%	-	0.1%
Buses	0	37	0	37	-	0	-	18	0	0	18	-	0	0	0	0	-	55
% Buses	0%	2.1% 0		2.0%	-	-	-	0.9%	0%		0.9%	-	0%		0%	0%	-	1.4%
Bicycles on Road	0		0	7	-	0	-	7	1	0	8	-	2	0	0	2	-	17
% Bicycles on Road	0%	0.4% 0	%	0.4%	-	-	-	0.4%	1.1%	0%	0.4%	-	2.6%	0%	0%	1.8%	-	0.4%

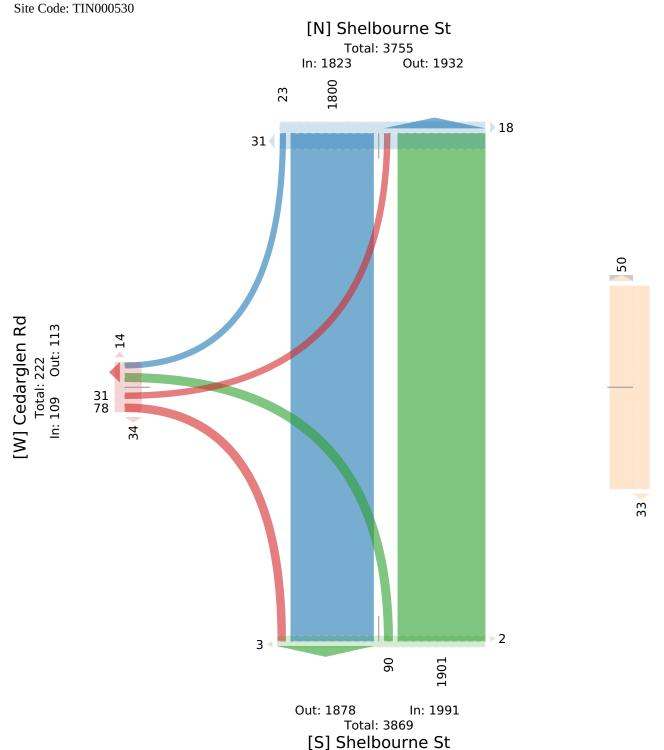
10					5								Cedarglen Rd						
Direction	Southbo	und					Westbour	nd	Northbound					Eastbound					
Time	R		Г	U	Арр	Ped*	Арр	Ped*	Т	L	U	Арр	Ped*	R	L	U	Арр	Ped*	Int
Pedestrians	-		-	-	-	49	-	83	-	-	-	-	5	-	-	-	-	48	
% Pedestrians	-		-	-	-	100%	-	100%	-	-	-	-	100%	-	-	-	-	100%	-
Bicycles on Crosswalk	-		-	-	-	0	-	0	-	-	-	-	0	-	-	-	-	0	
% Bicycles on Crosswalk	-		-	-	-	0%	-	0%	-	-	-	-	0%	-	-	-	-	0%	· ·

*Pedestrians and Bicycles on Crosswalk. L: Left, R: Right, T: Thru, U: U-Turn

Febru... - TMC

Tue Feb 28, 2023 Full Length (7:30 AM-9:30 AM, 2 PM-6 PM) All Classes (Motorcycles, Lights, Single-Unit Trucks, Articulated Trucks, Buses, Pedestrians, Bicycles on Road, Bicycles on Crosswalk) All Movements ID: 1045666, Location: 48.479835, -123.335547, **McElhanney**

Provided by: McElhanney Kamloops 710 Laval Crescent, Kamloops, BC, V2C5P3, CA



[E] Sidewalk Only

Febru... - TMC



McElhanney

Provided by: McElhanney Kamloops 710 Laval Crescent, Kamloops, BC, V2C5P3, CA

Tue Feb 28, 2023 AM Peak (7:45 AM - 8:45 AM) All Classes (Motorcycles, Lights, Single-Unit Trucks, Articulated Trucks, Buses, Pedestrians, Bicycles on Road, Bicycles on Crosswalk) All Movements ID: 1045666, Location: 48.479835, -123.335547, Site Code: TIN000530

Leg	Shelbour	ne St				Sidewalk	Only	Shelbour		Cedarglen Rd								
Direction	Southbou	und				Westboun	d	Northbou	ind				Eastboun	d				
Time	R	Т	U	Арр	Ped*	Арр	Ped*	Т	L	U	Арр	Ped*	R	L	U	Арр	Ped*	Int
2023-02-28 7:45AM	1	92	0	93	1	0	1	32	0	0	32	0	1	0	0	1	2	126
8:00AM	0	74	0	74	2	0	0	48	0	0	48	0	1	0	0	1	3	123
8:15AM	1	89	0	90	3	0	6	65	0	0	65	0	4	1	0	5	0	160
8:30AM	1	78	0	79	2	0	1	56	1	0	57	0	1	1	0	2	3	138
Total	3	333	0	336	8	0	8	201	1	0	202	0	7	2	0	9	8	547
% Approach	0.9%	99.1%	0%	-	-	-	-	99.5%	0.5%	0%	-	-	77.8%	22.2%	0%	-	-	-
% Total	0.5%	60.9%	0%	61.4%	-	0%	-	36.7%	0.2%	0%	36.9%	-	1.3%	0.4%	0%	1.6%	-	-
PHF	0.750	0.905	-	0.903	-	-	-	0.773	0.250	-	0.777	-	0.438	0.500	-	0.450	-	0.855
Motorcycles	0	0	0	0	-	0	-	0	0	0	0	-	0	0	0	0	-	C
% Motorcycles	0%	0%	0%	0%	-	-	-	0%	0%	0%	0%	-	0%	0%	0%	0%	-	0%
Lights	2	328	0	330	-	0	-	199	1	0	200	-	7	2	0	9	-	539
% Lights	66.7%	98.5%	0%	98.2%	-	-	-	99.0%	100%	0%	99.0%	-	100%	100%	0%	100%	-	98.5%
Single-Unit Trucks	1	2	0	3	-	0	-	1	0	0	1	-	0	0	0	0	-	4
% Single-Unit Trucks	33.3%	0.6%	0%	0.9%	-	-	-	0.5%	0%	0%	0.5%	-	0%	0%	0%	0%	-	0.7%
Articulated Trucks	0	0	0	0	-	0	-	0	0	0	0	-	0	0	0	0	-	C
% Articulated Trucks	0%	0%	0%	0%	-	-	-	0%	0%	0%	0%	-	0%	0%	0%	0%	-	0%
Buses	0	3	0	3	-	0	-	1	0	0	1	-	0	0	0	0	-	4
% Buses	0%	0.9%	0%	0.9%	-	-	-	0.5%	0%	0%	0.5%	-	0%	0%	0%	0%	-	0.7%
Bicycles on Road	0	0	0	0	-	0	-	0	0	0	0	-	0	0	0	0	-	0
% Bicycles on Road	0%	0%	0%	0%	-	-	-	0%	0%	0%	0%	-	0%	0%	0%	0%	-	0%
Pedestrians	-	-	-	-	8	-	8	-	-	-	-	0	-	-	-	-	8	
% Pedestrians	-	-	-	-	100%	-	100%	-	-	-	-	-	-	-	-	-	100%	-
Bicycles on Crosswalk	-	-	-	-	0	-	0	-	-	-	-	0	-	-	-	-	0	
% Bicycles on Crosswalk	-	-	-	-	0%	-	0%	-	-	-	-	-	-	-	-	-	0%	-

*Pedestrians and Bicycles on Crosswalk. L: Left, R: Right, T: Thru, U: U-Turn

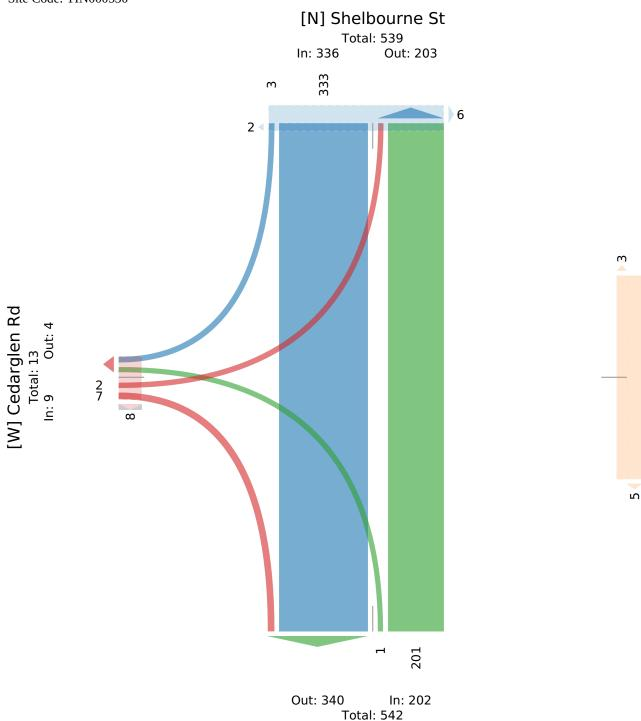
Febru... - TMC

Tue Feb 28, 2023 AM Peak (7:45 AM - 8:45 AM) All Classes (Motorcycles, Lights, Single-Unit Trucks, Articulated Trucks, Buses, Pedestrians, Bicycles on Road, Bicycles on Crosswalk) All Movements ID: 1045666, Location: 48.479835, -123.335547, Site Code: TIN000530





Provided by: McElhanney Kamloops 710 Laval Crescent, Kamloops, BC, V2C5P3, CA



[S] Shelbourne St

Shelbourne Street And Cedarglen Road -Febru... - TMC

Tue Feb 28, 2023

PM Peak (5 PM - 6 PM) - Overall Peak Hour All Classes (Motorcycles, Lights, Single-Unit Trucks, Articulated Trucks, Buses, Pedestrians, Bicycles on Road, Bicycles on Crosswalk) All Movements ID: 1045666, Location: 48.479835, -123.335547, Site Code: TIN000530



McElhanney

Provided by: McElhanney Kamloops 710 Laval Crescent, Kamloops, BC, V2C5P3, CA

Leg Shelbourne St Sidewalk Only Shelbourne St Cedarglen Rd Direction Southbound Westbound Northbound Eastbound Time R Т U Арр Ped* Арр Ped* Т L U App Ped* R L U Арр Ped* Int 2023-02-28 5:00PM 2 82 97 5 0 3 0 0 84 2 0 8 102 0 1 4 3 190 4 2 76 0 78 0 105 8 0 0 2 2 0 4 195 5:15PM 3 113 4 5:30PM 0 82 0 82 2 0 4 123 4 0 127 0 6 1 0 7 2 216 5:45PM 3 73 0 76 0 0 0 103 5 0 108 0 4 4 0 8 4 192 7 320 8 0 15 428 22 450 23 13 793 313 0 0 0 13 10 0 Total % Approach 2.2% 97.8% 0% 95.1% 4.9% 0% 56.5% 43.5% 0% 56.7% 0.9% 39.5% 0% 40.4% 0% 54.0% 2.8% 0% 1.6% 1.3% 0% 2.9% % Total 0.583 0.942 0.952 0.750 0.542 0.719 0.910 PHF -0.866 -0.880 0.625 --Motorcycles 0 0 0 0 0 0 0 0 0 0 0 0 0 0 % Motorcycles 0% 0% 0% 0% _ 0% 0% 0% 0% 0% 0% 0% 0% 0% 7 300 0 307 0 421 21 442 13 23 772 Lights 0 10 0 100% 95.8% 0% 98.4% 95.5% 0% 98.2% 100% 100% 0% 100% 97.4% % Lights 95.9% _ 0 Single-Unit Trucks 0 0 1 0 0 0 0 0 0 0 0 1 1 0% % Single-Unit Trucks 0% 0.3% 0% 0.3% -0% 0% 0% 0% 0% 0% 0% 0.1% Articulated Trucks 0 0 0 0 0 0 0 0 0 0 0 0 0 0 0% 0% 0% 0% % Articulated Trucks 0% 0% 0% 0% 0% 0% 0% 0% 0% _ 0 8 0 8 0 5 0 0 5 0 0 0 0 13 Buses % Buses 0% 2.6% 0% 2.5% 1.2% 0% 0% 1.1% 0% 0% 0% 0% 1.6% -Bicycles on Road 0 3 0 0 0 4 0 4 0 2 1 0 0 7 % Bicycles on Road 1.3% 0% 4.5% 0% 0% 0% 0% 0% 0.9% 0% 1.3% _ 0.5% 0.7% Pedestrians 8 15 13 _ _ _ _ _ _ 0 _ - 100% 100% 100% % Pedestrians --_ _ _ --_ -_ --Bicycles on Crosswalk 0 0 0 0 --------% Bicycles on Crosswalk 0% 0% 0% ---_ --_ _ -_

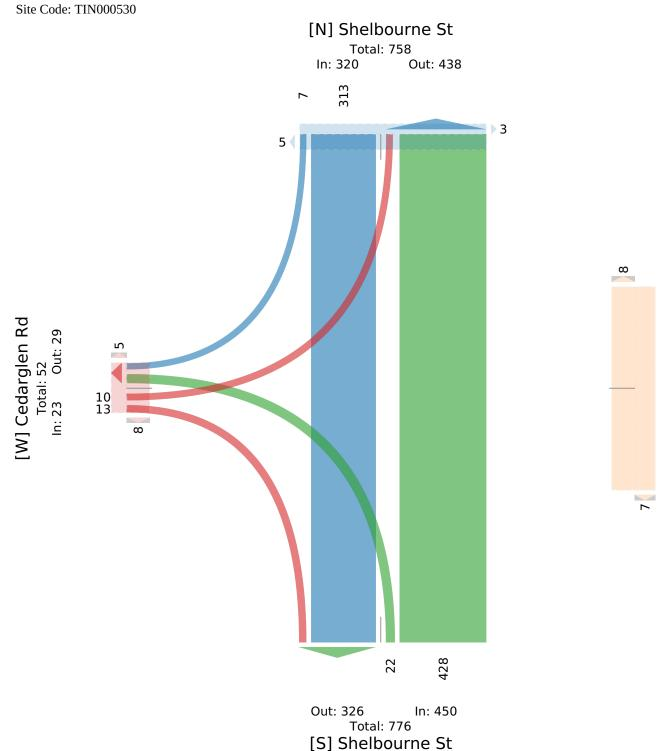
[•]Pedestrians and Bicycles on Crosswalk. L: Left, R: Right, T: Thru, U: U-Turn

Febru... - TMC

Tue Feb 28, 2023 PM Peak (5 PM - 6 PM) - Overall Peak Hour All Classes (Motorcycles, Lights, Single-Unit Trucks, Articulated Trucks, Buses, Pedestrians, Bicycles on Road, Bicycles on Crosswalk) All Movements ID: 1045666, Location: 48.479835, -123.335547,



Provided by: McElhanney Kamloops 710 Laval Crescent, Kamloops, BC, V2C5P3, CA



[E] Sidewalk Only